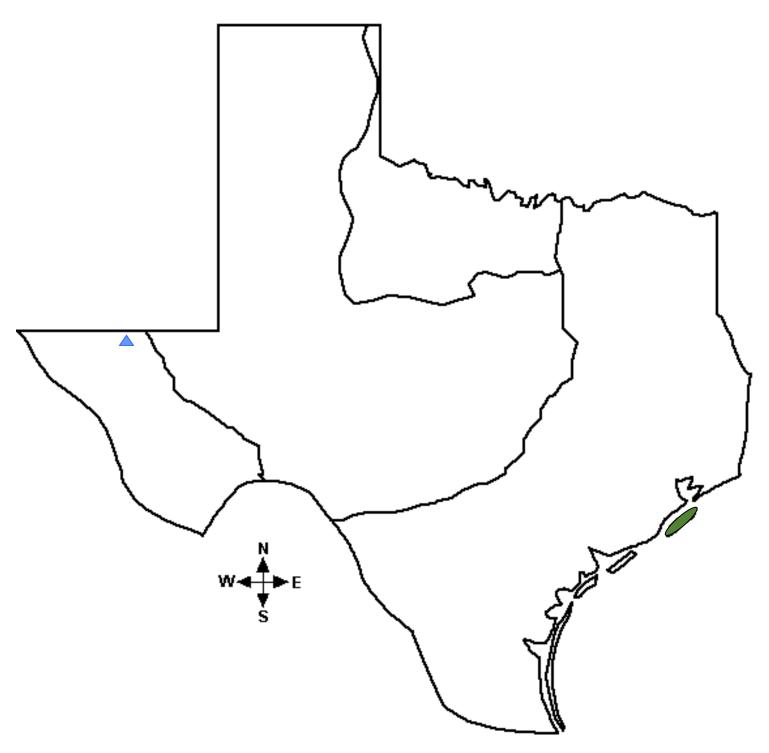
MAP: REGIONS OF TEXAS | MAP LABELING

DIRECTIONS: On the map, (1) DRAW/LABEL all entities listed below and (2) lightly shade the REGIONS. Map Textbook Pages: RA20 | RA21 | 73

Gulf Coastal Plains [GREEN]	North Central Plains [YELLOW]
LANDFORMS	CITIES
 Galveston Island () 	Fort Worth
	 Abilene
CITIES	 Wichita Falls
 Houston 	 Waco
 San Antonio 	
 Dallas 	WATER [Rivers: LIGHT BLUE lines]
 Austin 	 Red River
 Corpus Christi 	 Brazos River
 Brownsville 	
 Laredo 	
WATER [Rivers: LIGHT BLUE lines]	
 GULF OF MEXICO 	
Rio Grande	
Nueces River	
 Colorado River 	
 Trinity River 	
Great Plains [ORANGE]	Mountains & Basins [RED]
LANDFORMS	LANDFORMS
 Balcones Escarpment 	 Guadalupe Peak (⁽)
 Caprock Escarpment 	 Big Bend National Park
 Llano Estacado 	
 Edwards Plateau 	CITIES
	 El Paso
CITIES	
 Amarillo 	WATER [Rivers: LIGHT BLUE lines]
 Lubbock 	 Pecos River
 Midland 	 Rio Grande (Yes, label it twice!)
 Odessa 	
WATER [Rivers: LIGHT BLUE lines]	
 Canadian River 	DRAW / LABEL
	MEXICO
	 New Mexico [NM]
	 Oklahoma [OK]
	 Arkansas [AR]
	 Louisiana [LA]

Period: _____ 08 / 27 / 19

DIRECTIONS: On the map, (1) DRAW/LABEL all entities listed on the back and (2) lightly shade the REGIONS. Map Textbook Pages: RA20 | RA21 | 73

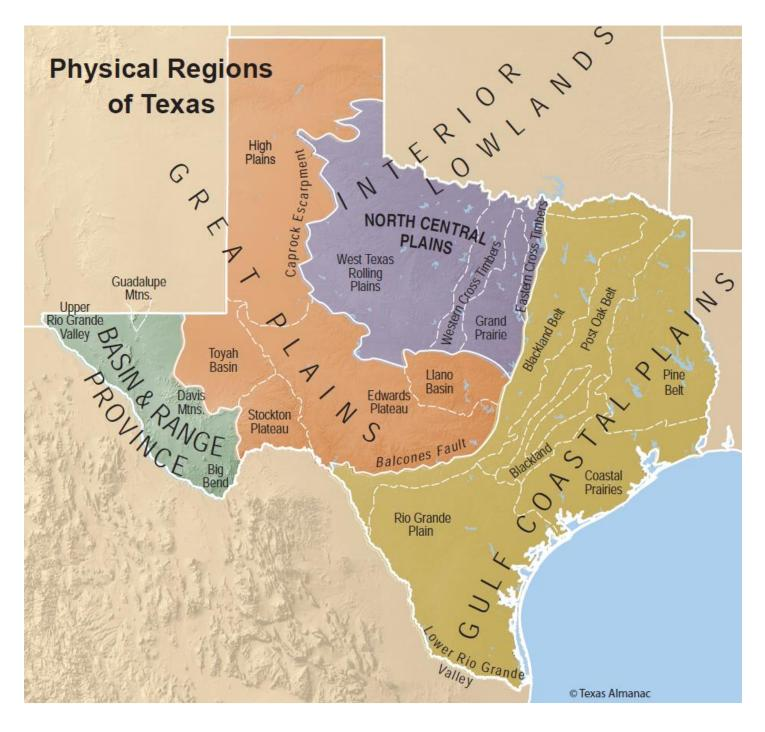


4

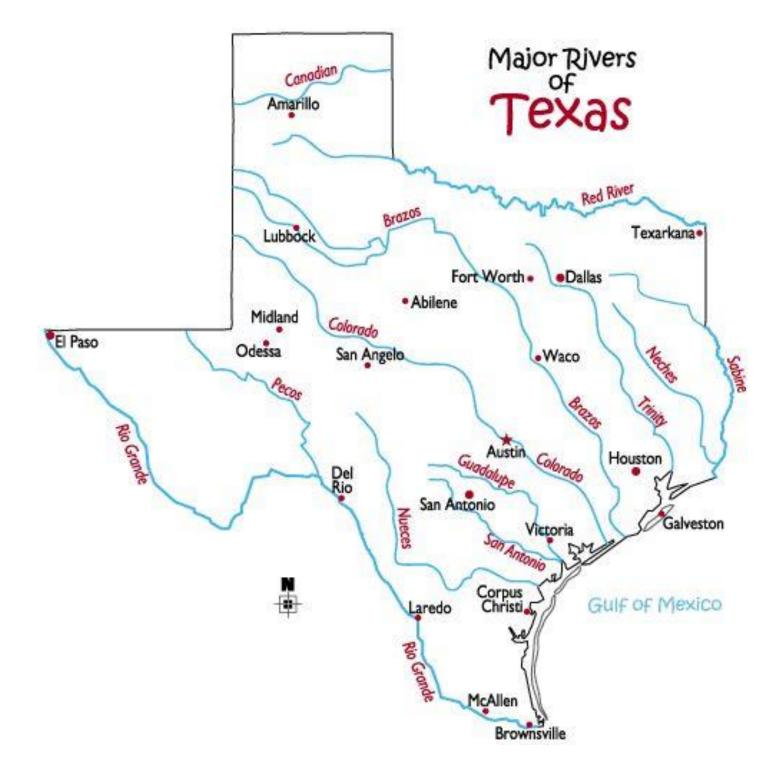
MAP: PRINCIPAL RIVERS OF TEXAS



MAP: PHYSICAL REGIONS OF TEXAS



MAP: RIVERS + CITIES OF TEXAS



MAP: REGIONS + CITIES OF TEXAS

